



Visualizing Upper Trophic and Ecosystem Modeling Outputs with EverVIEW to Inform the Decision Process in Coastal Louisiana


2012 Master Plan

Craig Conzelmann | Carol Parsons Richards | Kevin Suir






- Loss of nearly 2,000 sq mi of wetland since the 1930s
- 2007 Master Plan ecological restoration and risk reduction
- 5-yr updates, Coastal Protection and Restoration Authority
- 2012 Master Plan Approved by LA Legislature









Flood Protection

Reduce economic losses from stormbased flooding

Natural Processes

Promote a sustainable coastal ecosystem by harnessing the processes of the natural system

Coastal Habitats

Provide habitats suitable to support an array of commercial and recreational activities coast wide

Cultural Heritage


Sustain Louisiana's unique heritage and culture

Working Coast

Provide a viable working coast to support industry







Flood Protection

Reduce economic losses from stormbased flooding

Natural Processes

Promote a sustainable coastal ecosystem by harnessing the processes of the natural system

Coastal Habitats

Provide habitats suitable to support an array of commercial and recreational activities coast wide

Cultural Heritage

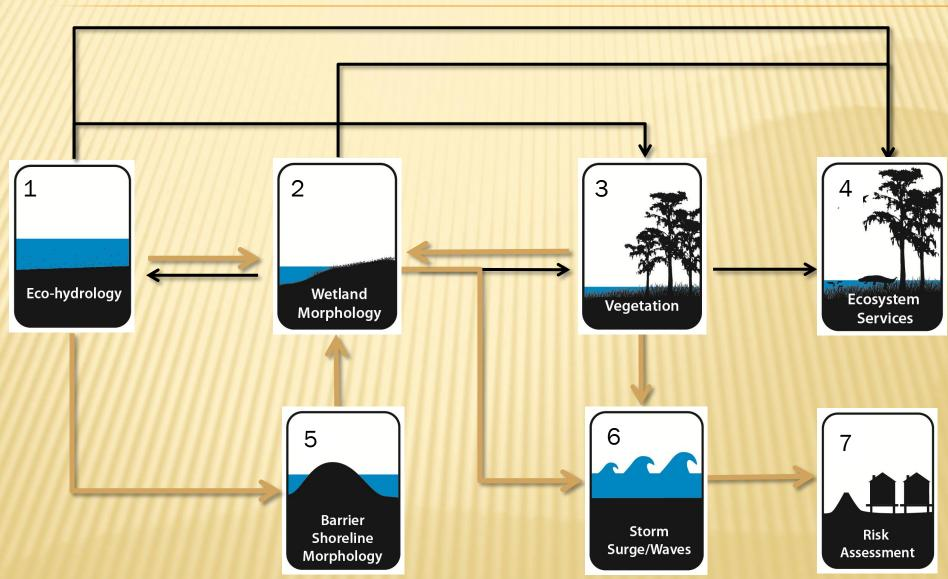
Sustain Louisiana's unique heritage and culture

Working Coast

Provide a viable working coast to support industry

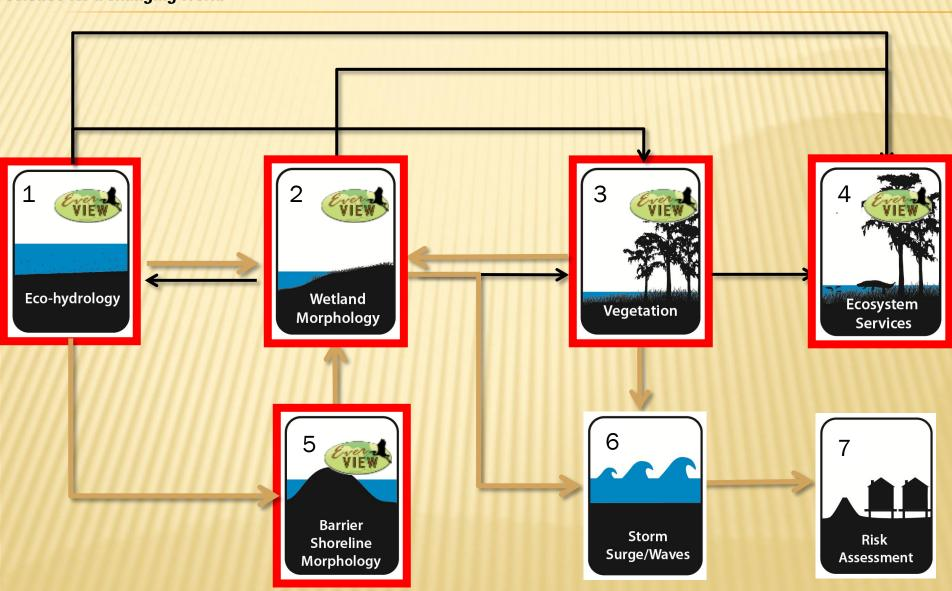


















- Coast-wide scale
- 50-year planning horizon
- Scenarios "Moderate Future Scenario"
 - "Less Optimistic Future Scenario"
 - "Moderate Future Scenario w/ High SLR"
- Future Without Action (FWOA)

23 Upper Trophic Level and Ecosystem Service models
 425 Individual projects (3700 individual runs)
 185 Uncertainty Analysis Model Runs





~50,000 files

~2 Terabytes of data

All within 18 months

How do you really SEE all the data?





- Joint Ecosystem Modeling (JEM)
 - Standards compliant modeling outputs

- EverVIEW: standards compliant data viewer
 - Increased data value across agencies
 - Interchangeable toolsets



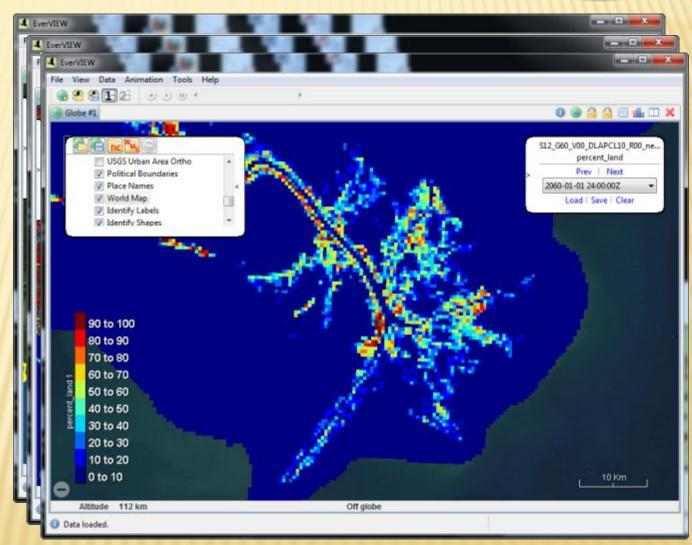








- Map viewer
- Table viewer
- Multi map mode
- Thematic Data(HSI)
- Location tracking
- Animation
- Extensions
 - EverCalc
 - EverChart

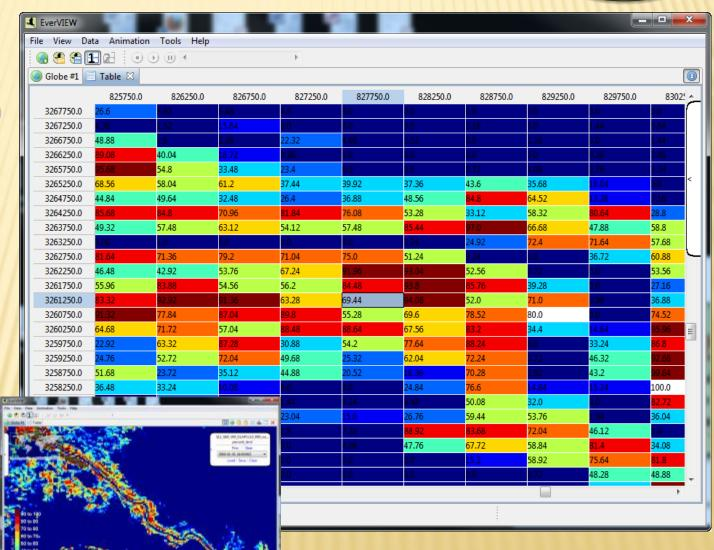








- Map viewer
- Table viewer
- Multi map mode
- Thematic Data(HSI)
- Location tracking
- Animation
- Extensions
 - EverCalc
 - EverChart

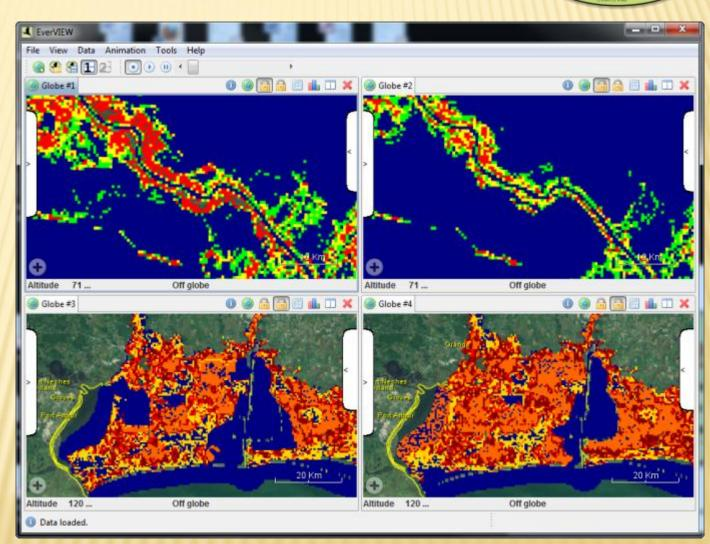








- Map viewer
- Table viewer
- Multi map mode
- Thematic Data(HSI)
- Location tracking
- Animation
- Extensions
 - EverCalc
 - EverChart

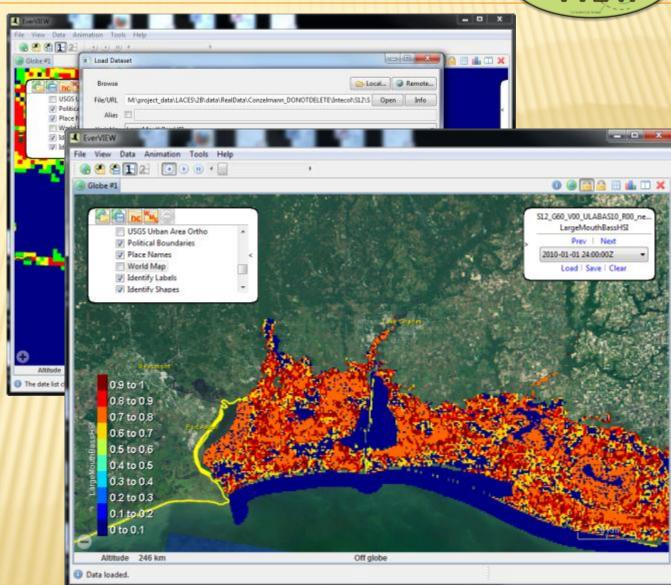






EVERVIEW CAPABILITIES

- Map viewer
- Table viewer
- Multi map mode
- Thematic Data(HSI)
- Location tracking
- Animation
- Extensions
 - EverCalc
 - EverChart

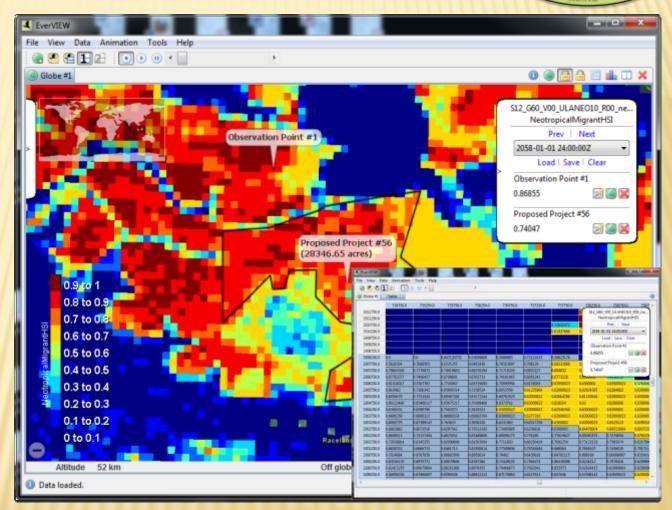








- Map viewer
- Table viewer
- Multi map mode
- Thematic Data(HSI)
- Location tracking
- Animation
- Extensions
 - EverCalc
 - EverChart

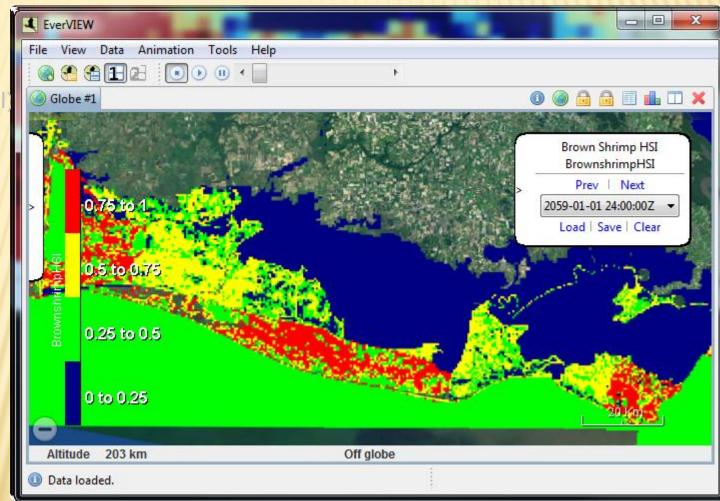








- Map viewer
- Table viewer
- Multi map mode
- Thematic Data(HSI)
- Location tracking
- Animation
- Extensions
 - EverCalc
 - EverChart

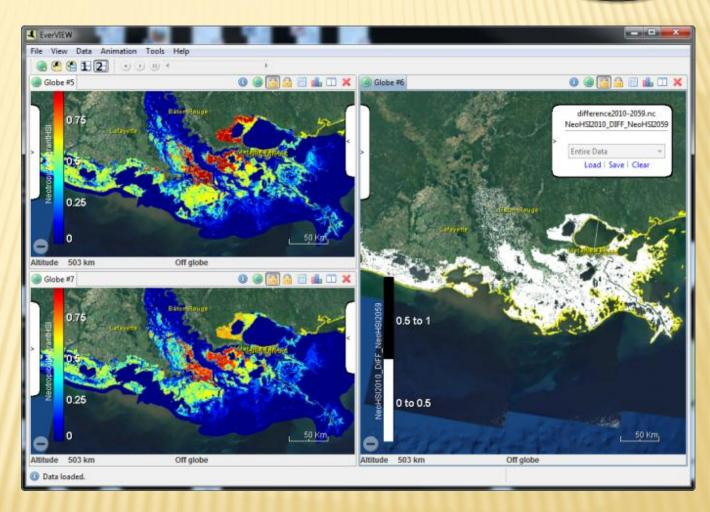








- Map viewer
- Table viewer
- Multi map mode
- Thematic Data(HSI)
- Location tracking
- Animation
- Extensions
 - EverCalc
 - EverChart

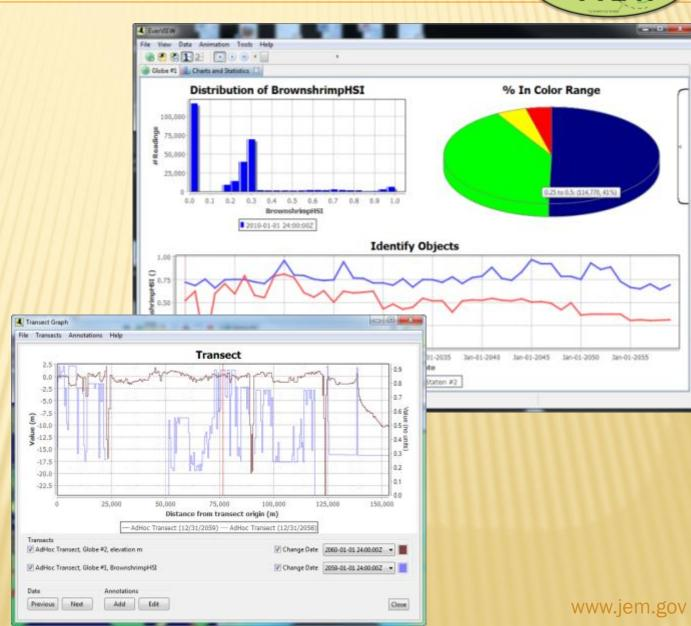








- Map viewer
- Table viewer
- Multi map mode
- Thematic Data(HSI)
- Location tracking
- Animation
- Extensions
 - EverCalc
 - EverChart







EverVIEW helps you SEE the data...

Enables isolation and inspection of ONE element in a multi-dimensional environment.

Future Scenarios

Time

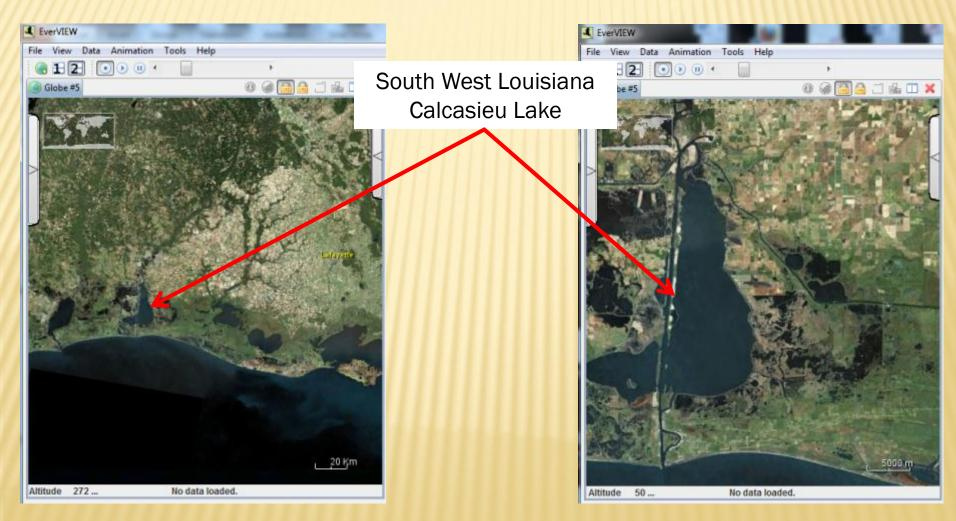
Project Effects





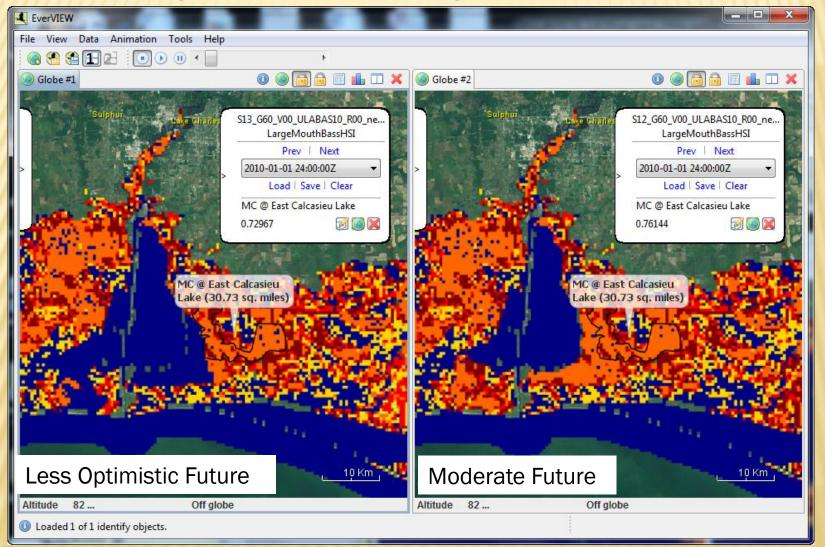


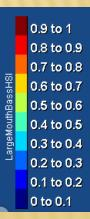
- Comparing Across Scenarios Less Optimistic vs Moderate Futures
 - Large Mouth Bass HSI























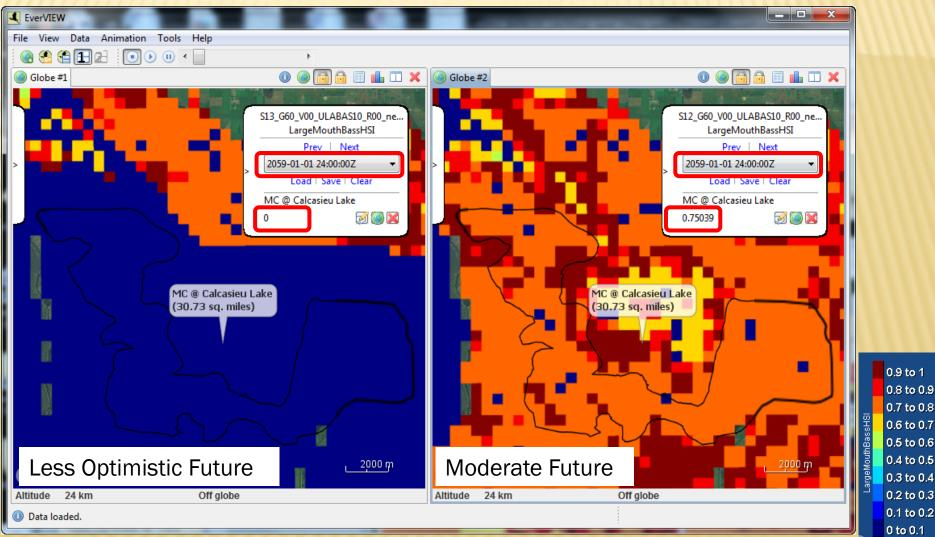








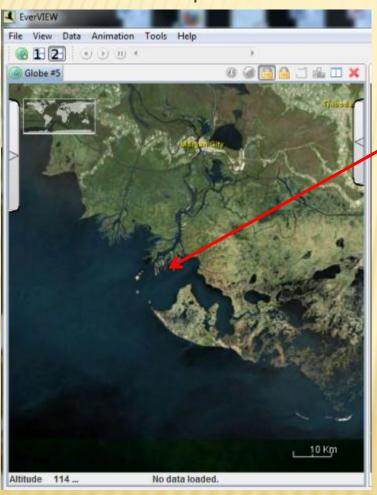








- Comparing Across Time Periods Year 1 vs Year 50
 - Brown Shrimp HSI

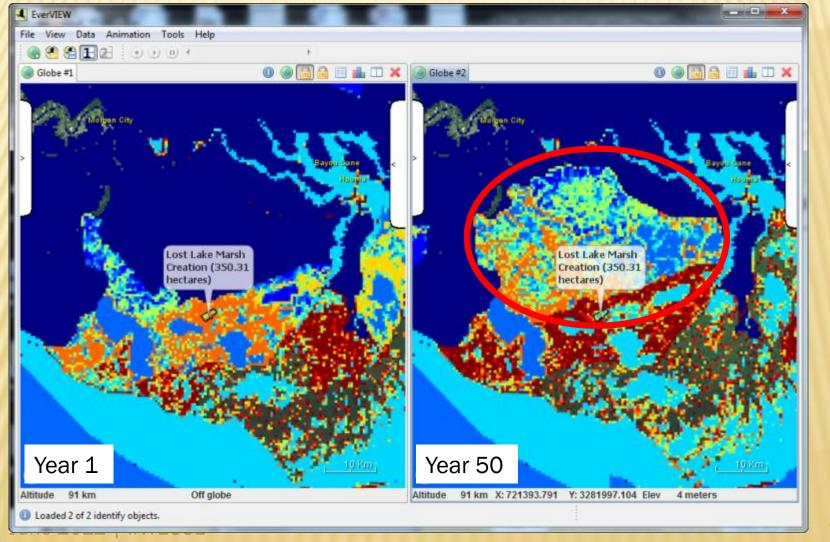



South Central Louisiana Atchafalaya River





- Comparing Across Time Periods Year 1 vs Year 50
 - Brown Shrimp HSI (Moderate Future Scenario Future Without Action)

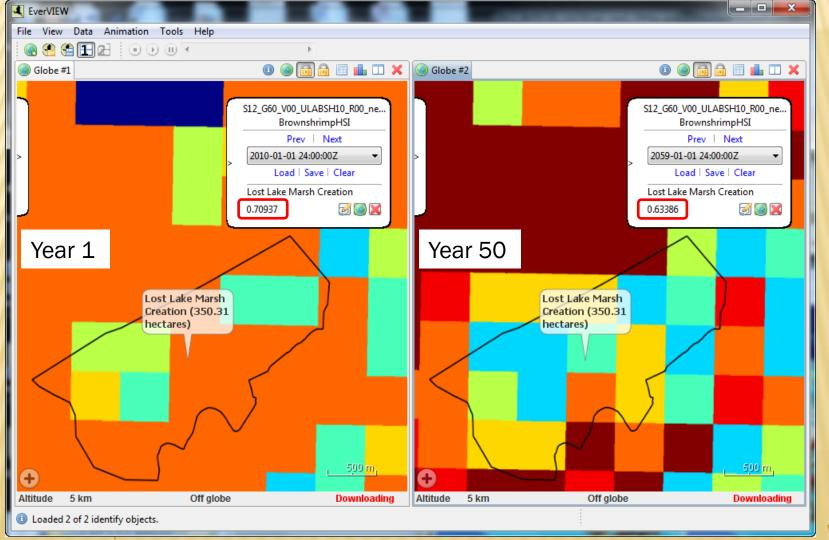


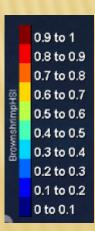






- Comparing Across Time Periods Year 1 vs Year 50
 - Brown Shrimp HSI (Moderate Future Scenario Future Without Action)

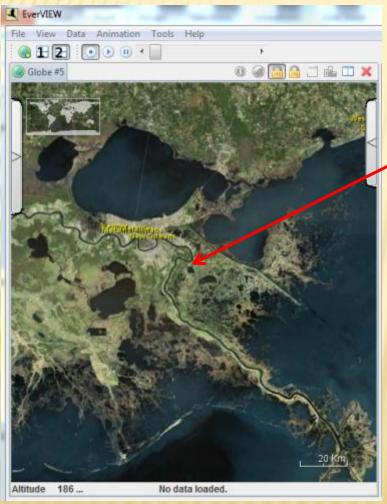








Comparing between FWOA and Project

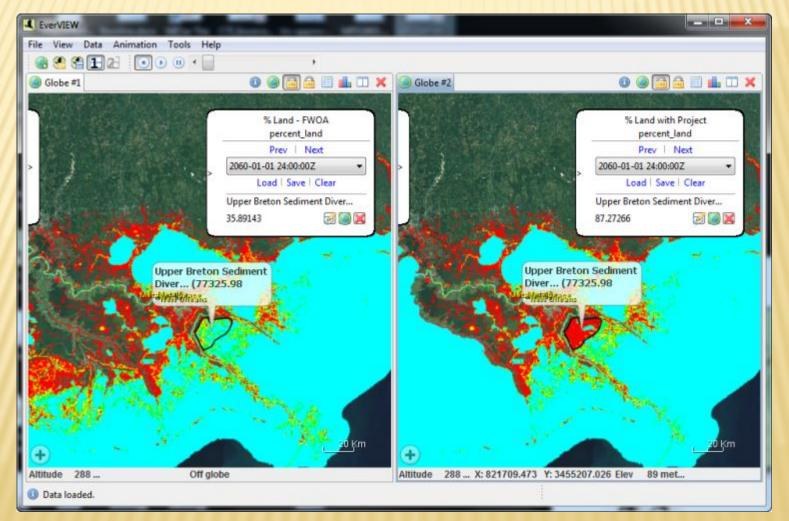


South Eastern Louisiana Upper Breton Sediment Diversion 250,000 Cubic Feet per Second





Comparing between FWOA and Project - Percent Land

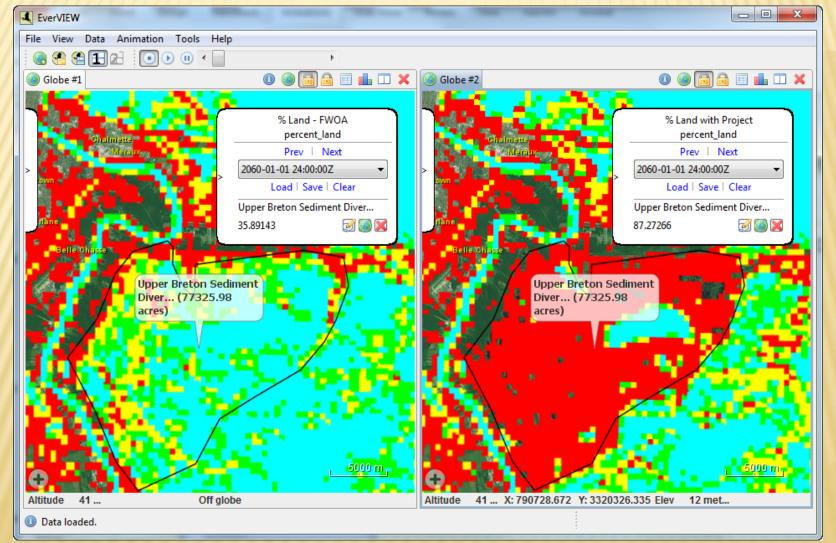








Comparing between FWOA and Project - Percent Land

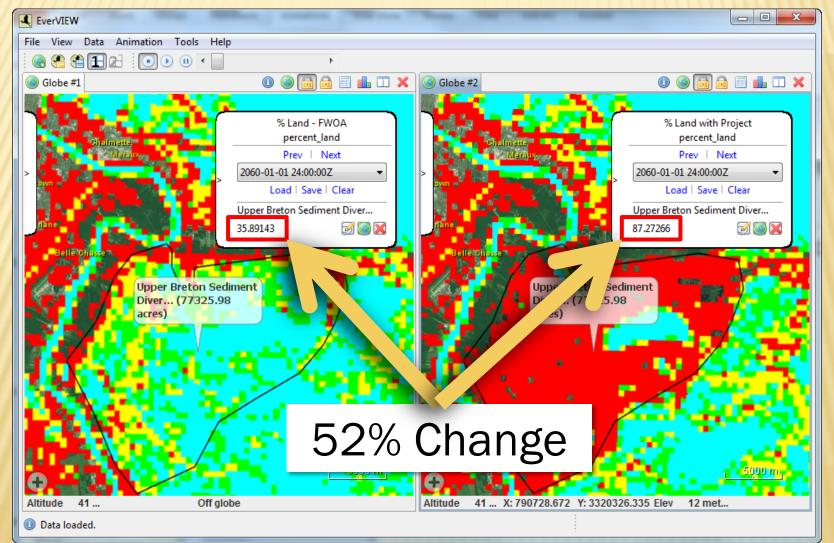








Comparing between FWOA and Project - Percent Land









EverVIEW lets the user **SEE** the data.





If you'd like to SEE EverVIEW for yourself....



USGS JEM Booth